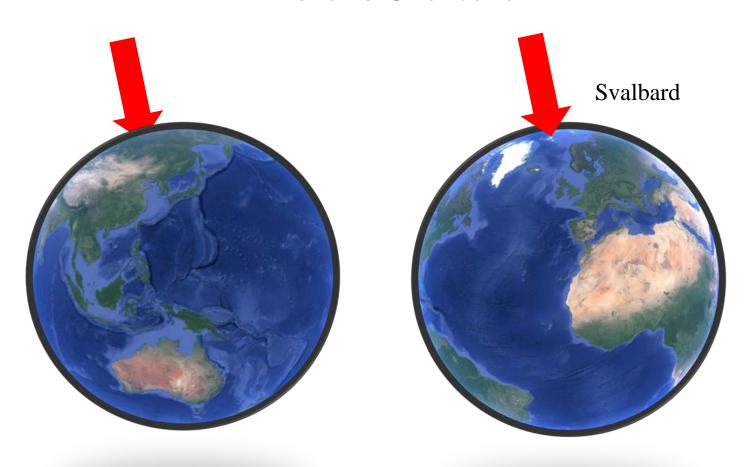





Where is Svalbard?





Kronebreen, Kongsfjorden in Svalbard









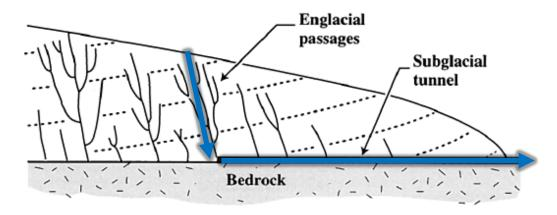
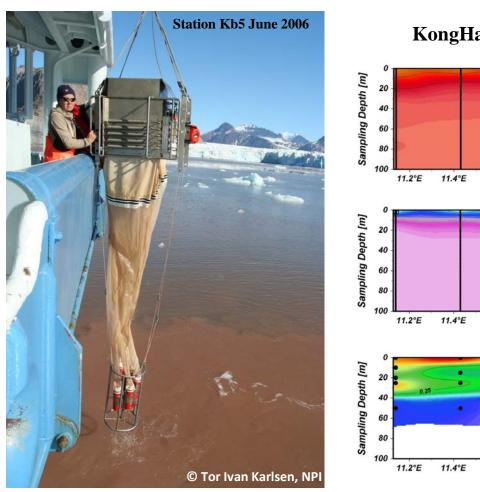
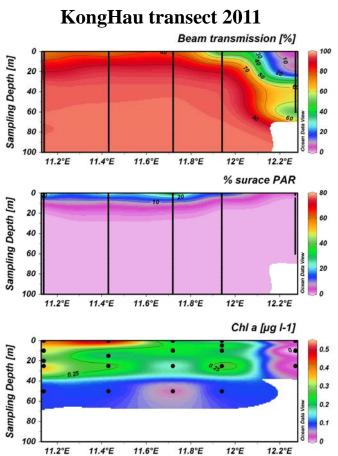


Figure 4. Fluid equipotentials (dotted curves) and a hypothetical network of arborescent englacial channels [after *Shreve*, 1985]. Reproduced with permission of the publisher, the Geological Society of America, Boulder, Colorado USA. Copyright @ 1985 Geological Society of America.



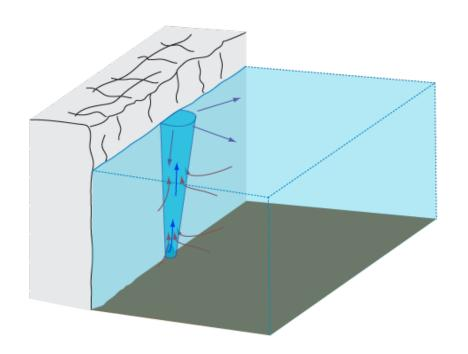
High sediment load limits PP close to the glacier during summer

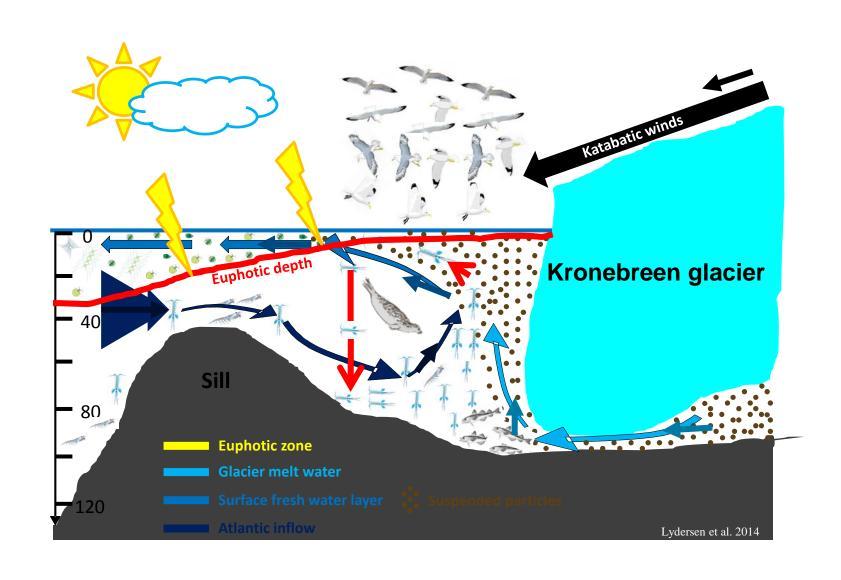






Seawater is entrained and draw zooplankton and fish with it to the surface





Sampling







Sampling

