



Arctic Climate Stem Study of Ocean, Sea Ice and Glaciers Interactions in Svalbard Area WP5: Freshwater from the land

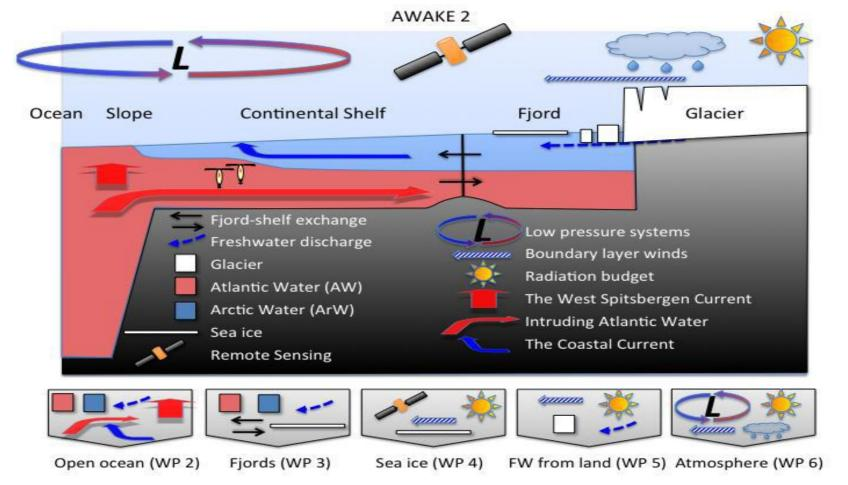


AWAKE-2



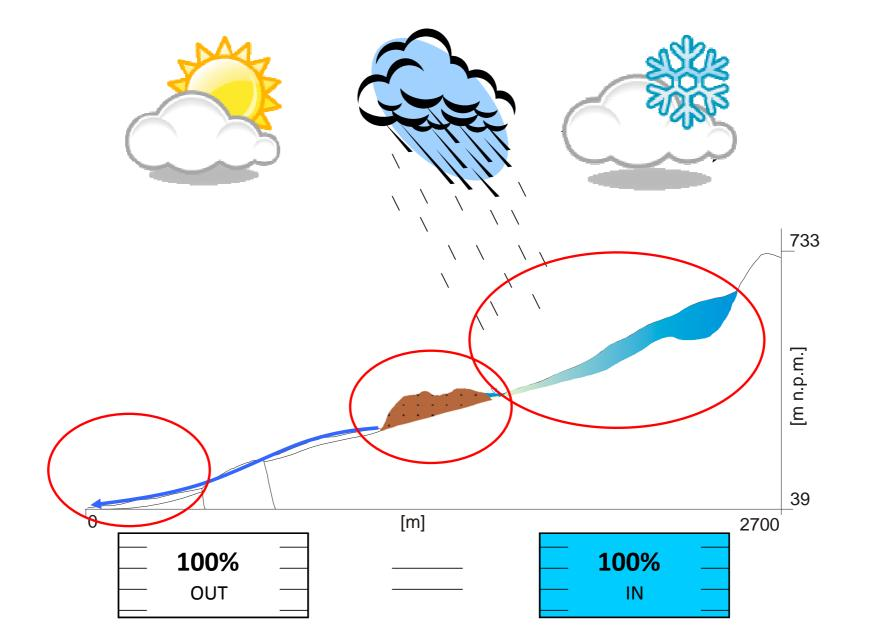







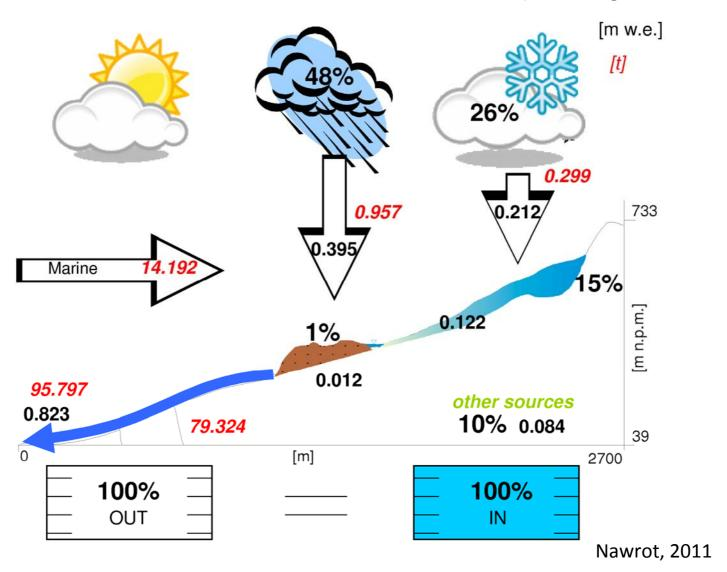


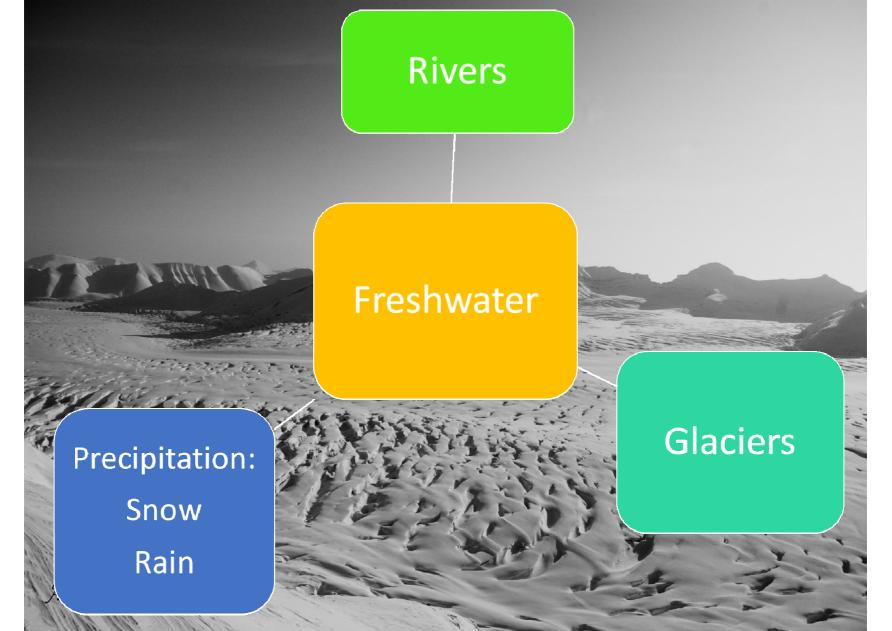






Water balance in 2008 - Ariedalen, Spitsbergen



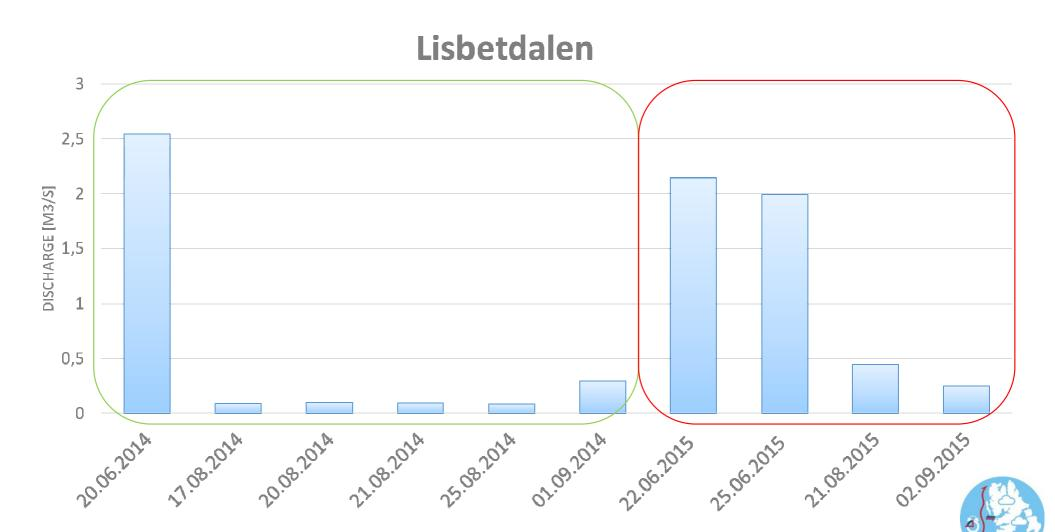




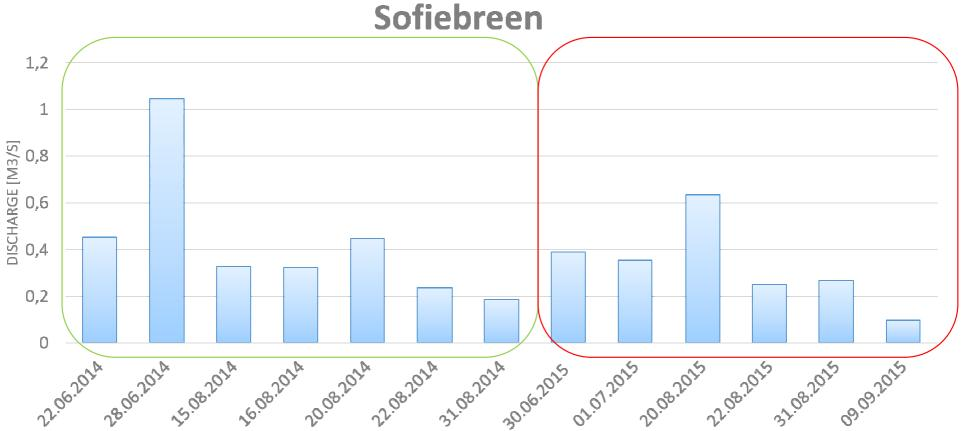
Hydromagnetic propeller measurement



Discharge



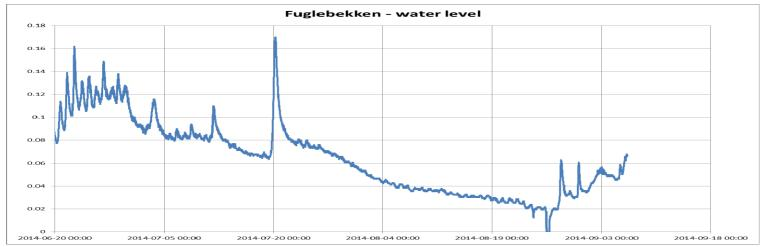
Discharge



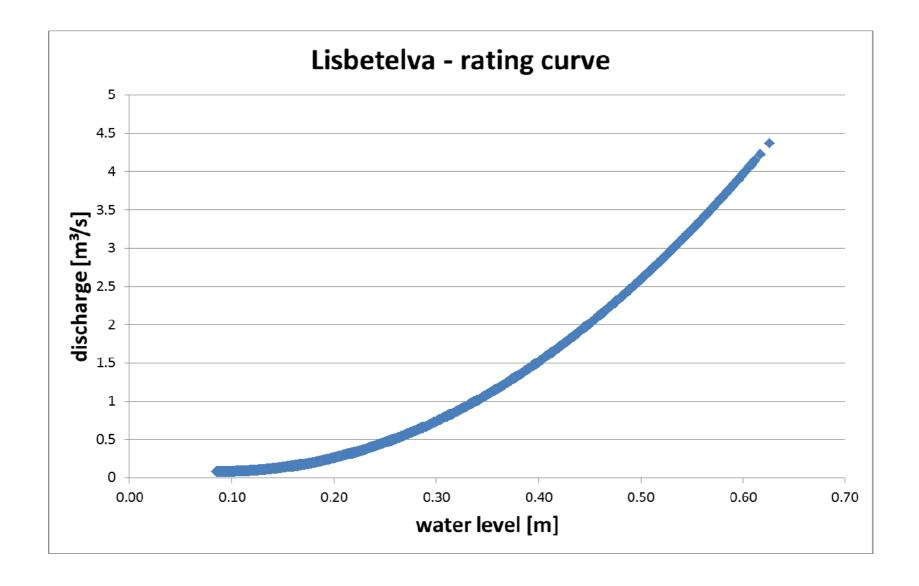


Water level loggers – measurements in every 10 minutes



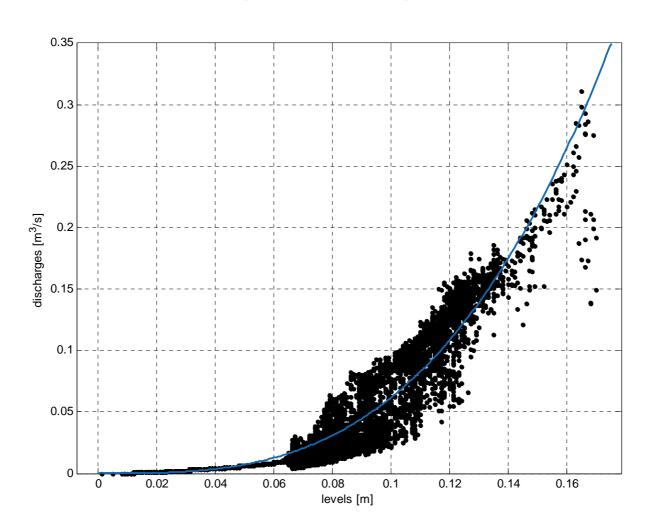









Rating curve - Fuglebekken

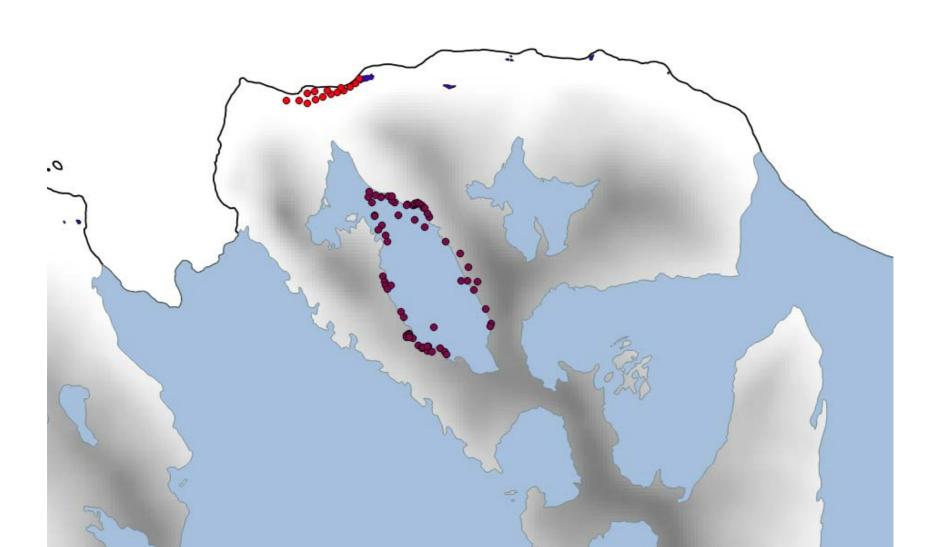


Glaciers and snow cover



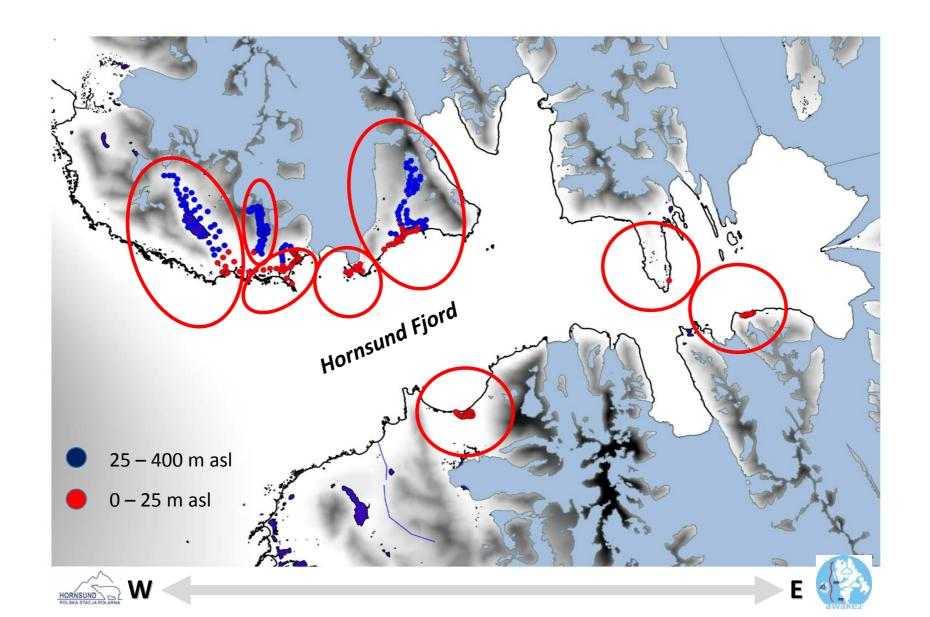


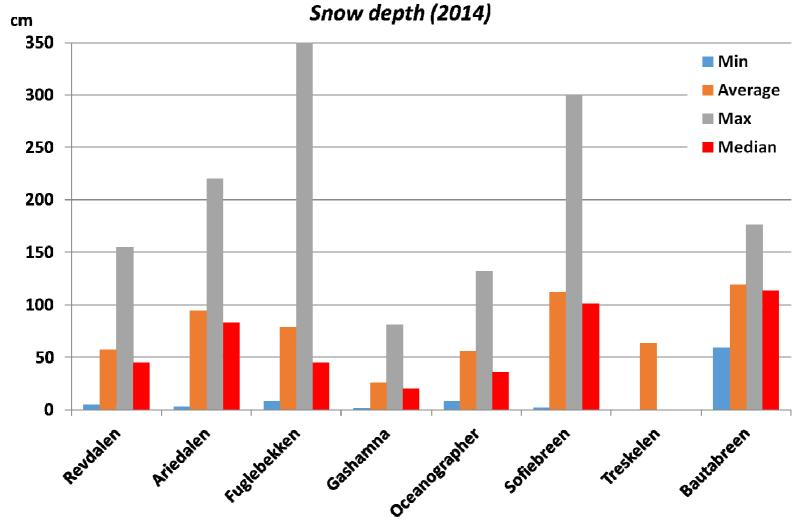
Bautabreen







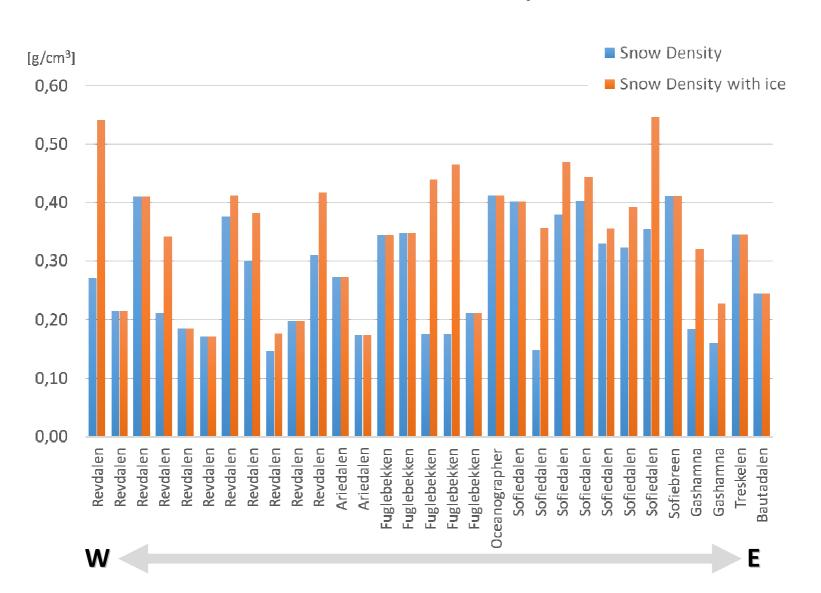








Mean snow density



Mean snow density up to 25 m asl

